The Government of the Republic of the Union of Myanmar Ministry of Livestock, Fisheries and Rural Development

Rural Development Strategic Framework

Date: 1st March, 2014

Ministry of Livestock Fisheries and Rural Development

Rural Development Strategy for Poverty Reduction

Concept Note

Context

- 1. Setting the frame work for integrated rural development and five grand strategies for poverty reduction
- 2. Prioritizing and Targeting Strategy
- 3. Synergy of Development Intervention and Multiplying Impacts Strategy
- 4. Sustainable Financing for Rural Development Strategy
- 5. Effective Collaboration Strategy
- 6. Good governance process for progressive rural development strategy
- 7. Timetable for Implementation Process
- 8. Miscellaneous
- 9. Appendix

Ministry of Livestock, Fisheries and Rural Development

Strategic Framework for Rural Development

1. Context

As Myanmar has been implementing a step-by-step measure for the transformation of political, economic and social sectors with great momentum, it has been trying to eradicate poverty throughout the whole nation by implementing community-based socio-economic development activities. Recently, it has had Rural Development Department reformed and incorporated into the Ministry of Livestock Breeding and Fisheries Industry and plan to reduce the number of poor people by implementing integrated rural development effectively and efficiently. Aiming to ensure all inclusive state holder participation in carrying out rural development activities for poverty reduction, the following discussion notes have been recorded to be considered as priority working proposals after discussing with international development organizations, civil societies and private business organizations for two times.

- (A) To effectively manage and carry out suitable activities for those who are in real need of help from the areas which really need intervention by organizing scattered expertise, technology, experience, capitals and funds by means of identifying implementing tools and project plans to ensure that all the able people can participate in rural development activities.
- (B) To enhance people's participation by adopting Decentralization Approach in implementing rural development activities.
- (C) To solve any cases to do with land tenure as it is important for small farmers
- (D) To use good results from microfinance, information and communication technology development, renewable energy development, environment conservation and agriculture and livestock breeding technology development collaboratively as necessary
- (E) To help improve social development and businesses directly as well as to help improve human rights conditions for local people, adopting Rights -based Approach.
- (F) Develop SMEs with participation of private businessmen in rural development activities for mutual benefits.
- (G) To strengthen community based organizations by developing human resources

A decision to set up a rural development strategy has been made in order to effectively implement all the activities mentioned in the above discussion notes. To write up a rural development strategy, a working committee will be formed to write concept paper for strategic framework and that is to be finalized and approved after consulting and taking advice from all the personal concerned.

2. Vision

Aligning with MDG goals, the vision of the framework is to improve socioeconomic life of rural populace and narrow down the urban-rural divides.

3. Mission

The missions are 1) addressing inclusive and sustainable rural development employing peoplecentered approach which aim to contribute the Nation's ultimate goal of reducing poverty rate by 16% by 2015; 2) strengthening community based organizations, building capacity of local communities, nurturing good governance process; and 3) mitigation of natural and social disasters and creation of resilience communities.

4. Setting the frame work for integrated rural development and five grand strategies for poverty reduction

The government has set up a development goal to reduce poverty to from 26% to 15% nationwide within coming 30 months.

According to initial surveys conducted by UNDP, it is found out that an average income per annum needs to be above 300,000ks to be able to have enough food rich in nutrition to be healthy. People who earn under this amount of income per year are considered people under poverty line. It will be necessary to increase incomes of each and individual household and socio-economic conditions so as to reduce the number of people living under poverty line and to bring about this, flexible and adaptable rural development strategy and tactics will need to be set up.

Thus, rural development policy that the government will set up and implement is -

"To reduce poverty with the emergence of a good governance process for progressive rural development by setting up and implementing most suitable self-help village development projects in a timely manner for the people who are in real need of help from special (priority) regions by means of implementing regular socio-economic development activities throughout the whole nation and organizing technology, expertise, capitals and development funds as well; by conducting their activities in harmony with special all-round central area development services for different sectors in the respective regions"

To effectively implement above-mentioned rural development policies, the following strategies will be set up.

Strategy (1) Prioritizing and Implementing All-round Development Strategy

Strategy (2) Synergy of Development Intervention and Multiplying Impacts Strategy.

Strategy (3) Sustainable Financing for Rural Development Strategy

Strategy (4) Effective Collaboration Strategy

Strategy (5) Good Governance Process for Progressive Rural Development strategy

It is aimed to gain the result of poverty reduction by creating good socio-economic conditions for (3)million people living in rural areas within coming (30) months by identifying and implementing strategies and tactics for each strategy.

5. **Prioritizing Strategy**

In implementing rural development activities, it is needed to prioritize plans and projects to effectively utilize human resources, capital, and other resources available as the nation has a lot of needs and necessities. As respective ministries will be carrying out development activities through the whole nation as usual, it is also aimed to identify and selecting some regions where poverty reduction activities should be focused on and village development activities will be conducted initially as pilot projects in those regions and they are expected to expand if they become successful.

Criteria for the Selection of Areas of Priority

(1) Development Need

- to select poor people from the regions that needs most help seriously for development
- to select districts and regions where a very high number of poor people are living in, based on current poverty map.

(2) Beneficiary Coverage

- to select the regions that can gain most benefits if development activities are carried out
- to select some regions from thus selected regions based on their population density

(3) Operational Feasibility

- to consider feasibility as a criterion apart from development need and beneficiary coverage
- to select areas of priority considering remarks by local people who have social and economic connections and by administrative personnel

(4) Social Equity

- to select areas of priority based on social equity among national races
- to select some areas form thus-selected areas taking into account advice from personnel concerned

(5) Visibility for Replicability

If initial development projects achieve a success, they need to be expanded .Therefore, the selected areas where development activities are to be conducted must be located in prime areas and they should be easily accessible by people to bringing about multiplying impacts. This last criterion is to be used to finalize the selected areas of priority, which have been selected by above-mentioned criteria. The status of poverty by districts and townships is mentioned as Appendix (A).

6. Synergy of Development Intervention and Multiplying Impacts

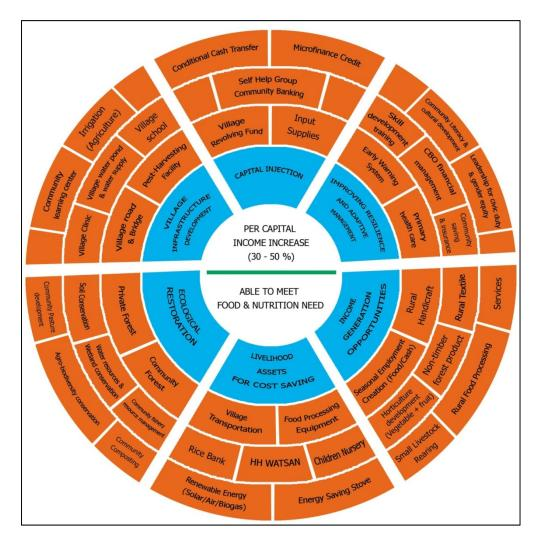
It is to set up self-help rural development project and all-round local development project in order to effectively conduct poverty reduction and rural development activities and to implement them collaboratively

(a) Participatory Village Development Plan

It refers to projects directly managed by people living in rural areas at village level with development help available by identifying their own needs. It is aimed to set up and implement suitable activities such as improving farming incomes, social condition for education and health, village electrification, environmental conservation, improving village infrastructure and improving livelihoods and administration skills within the project period of 24 months. To set up and implement their projects, village development committees constituted with local representatives will need to be formed and they will need to be trained to improve their capacity with the help of civil societies and they will have to write village development project proposals.Twice a year, village development project proposals written in each township will have to be scrutinized and approved transparently according to set strict rules.Then, approvedprojects will be funded and implemented directly by the village (or) suitable service providers.

Government departments in respectivetownships or international and local development organizations are to provide technical assistance to village development projects and to monitor and give advice on improvements of the projects.

The framework for strategy for poverty reduction that is to base on to make the process of setting up village development projects more systematic and effective is mentioned in the pie-chart(1).



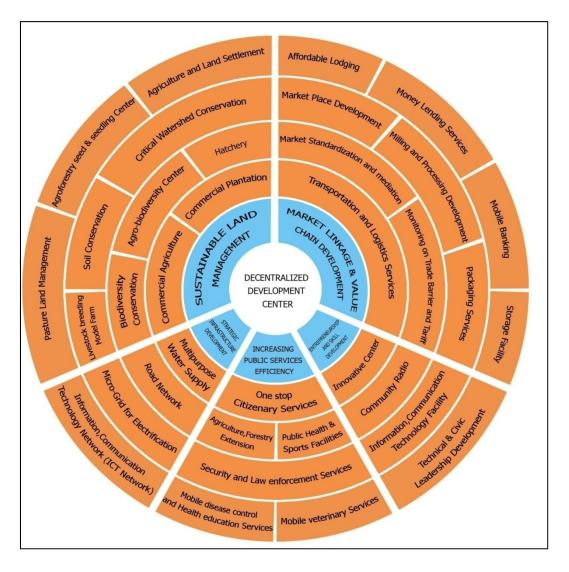
Strategic	Strategy	Tactics	Remarks
Aim			
Aim 30-50% increase in annual income of those under poverty line 150\$	1. Increasing Working capital	1.1 ConditionalCashTransferTransfer1.2 Micro credit1.3 Self1.3 SelfHelpGroupCommunity Banking1.4 Village Revolving Fund1.5 ProvidingInputs(seedgrain,chemicalfertilizers,fisheryequipment,domestic	Current statistics shows a need for Ks 150,000 increase in working capital so that those with per capita income of Ks 200,000 might enjoy 50% increase in income.
25\$	2. Livelihood assets to reduce livelihood burden & expenditure	livestock) 2.1 Expansion of potable water supply and construction of fly- proof latrines 2.2 Rural electrification with renewable energy 2.3 Distributing firewood- efficient stoves 2.4 Establishing paddy banks 2.5 Rural-based child care 2.6 Rural Transportation 2.7 Rural food preparation and processing	More guidelines will be made for rural development works especially those for each Tactic. 1) Feasible subsidiary works 2) Step for them 3) Preliminary needs 4) Major input aids 5) Inputs and working capital to be provided by the village 6) Management 7) Analysis &
	3. Increasing income generating opportunities	 3.1 Creating seasonal jobs for food or wages 3.2 Helping rural production of traditional fabrics 3.3 Development of rural handicrafts 3.4 Developing value-added food processing works 	Achievement Index 8) Preparation of reports 9) Basic Accounting Procedure needed 10) Miscellaneous

Table 1. Framework for Creating Rural Works for Poverty Reduction

Strategic	Strategy	Tactics	Remarks
Aim			
		in rural areas	
		3.5 Improving services in	
		rural areas (Mechanic	
		services, Hairdressing	
		etc)	
		3.6 Expanded extraction of	
		forestry products other	
		than wood and logs	
		3.7 Development of	
		livestock breeding on	
		self-manageable basis	
		3.8 Development of	
		Integrated Gardening	
100\$	4. Enabling physica	4.1 More construction and	
	environment for	maintenance of rural	
	boosting	roads & bridges	
	socioeconomic	4.2 Creating small- scale	
	development	irrigation works for	
		agriculture	
		4.3 Development of	
		watershed areas in the	
		countryside	
		4.4 Construction &	
		maintenance of village	
		schools	
		4.5 Construction and	
		maintenance of village	
		dispensary	
		4.6 Building multipurpose	
		central shelters in rural	
		areas	
		4.7 Building shelters for	
		processing, production	
		and storage of rural	
		products	

Strategic Aim	Strategy	Tactics	Remarks
50%	5. Balancing environmental	5.1 Creating community- owned forests	
	stability and	5.2 Creating forestry	
	ecological	plantation on self-	
	productivity	manageable basis of a	
		family	
		5.3 Community-based	
		development of free	
		range and pastures	
		5.4 Management of water	
		resources and swamps	
		in rural areas	
		5.5 Protection of	
		agricultural biodiversity	
		5.6 Community-based	
		waste management and	
		compost production	
		5.7 Community- based	
		conservation of fishery	
		resources	
	6. Improving	6.1 Improving livelihood	
	community	skills	
	strengthening	6.2 Development of	
	skill, resilience	e community-based	
	through	organs and	
	leadership and	improvement of their	
	social safety ne		
	to reduce socio		
	politico-ecologica		
	risks and		
	livelihood	for rural people.	
	vulnerability	6.4 Development of alarm	
		system for	
		preparedness against	
		natural disasters in rural	

Strategic	Strategy	Tactics	Remarks
Aim			
		areas	
		6.5 Improvement of	
		community-based	
		health care for the	
		public	
		6.6 Community-based	
		literacy and	
		maintenance of	
		traditional culture	
		activities	
		6.7 Training in citizenship,	
		gender equity and	
		leadership skills	



Strategic Aim	Strategy	Tactic	Remarks
33 Centres for integrated regional development to aid rural areas	1. Strategic Infrastructure Development	 1.1 Establishment of ICT network 1.2 Micro Grid for Electrification through renewable energy 1.3 Building a road network to aid regional economic development 	To be carried out through feasibility study and promotion of private investments
	2. Sustainable land - based economic development & natural resources management	 2.1 Protection of major watershed areas 2.2 Protection of land of biodiversity 2.3 Protection of land and fertile top-soil 2.4 Developing agricultural land and settlements 2.5 Commercial forest plantation 2.6 Commercial plantation 2.7 Protection of pastures and free range 2.8 Micro irrigation works 2.9 Establishing strain farms for livestock breeding 2.10 Garden for growing saplings of crops and plants 2.11 Station for seeding of fish 2.12 Garden for protection of plantation 	

Table 2. Framework for Planning Regional Development to Aid Rural Areas

Strategic Aim	Strategy	Tactic	Remarks
	3. Integrated Public Services Development (One stop Public Services)	 3.1 Comprehensive Public Services development for Citizens 3.2 Development of mobile public health care and disease control services 3.3 Development of mobile veterinary services 3.4 Development of farming education 3.5 Development of public sports activities 3.6 Improvement of security and law and order 	Public services can be made available for convenience at a central place, or in the same building
	4. Development marketing link and added value services	 4.1 Extension of market building for better commerce 4.2 Development of honest marketing standards and arbitration procedures for disputes 4.3 Development of small industries for milling and processing 4.4 Improvement of warehousing services 4.5 Development of packaging services 4.6 Development of transport and freight services 4.7 Development of accommodation facilities 4.8 Development of mobile 	To be carried out through feasibility study, increased private investment, quality control and coordination

Strategic Aim	Strategy	Tactic	Remarks
		banking services 4.9 Development of mortgaged micro loan services 4.10 Removing obstacles for added value production	
	5. Development works for promotion of human resources and efficiency improvement	 5.1 Development of ICT services 5.2 Local based radio broadcasts for variety educational purposes 5.3 Development of services to aid startups 5.4 Keeping a multipurpose training hall and holding regular courses for uplifting efficiency a) Citizenship and Leadership Course b) Livelihoods Training Course c) Course for Business Development d) Public Works Training Course e) Development of public participation 	

7. Strategy for Sustainable Financing

Poverty reduction requires large financing, and must necessarily be sustainable because it is not one-time effort on the part of the State. Thus the strategy takes local revenue as a base, then to receive yearly State subsidies and contributions from organizations local and foreign, civil society and the private sector each according to their own interests. Funds for reduction of rural poverty are to be established at Township, District and Region levels. The locals, knowing that their taxes directly revert to community development, may likely be more willing to bear them. Hence the amount of development funds will increase in the long term. The Fund for Reduction of Rural Poverty is to be divided into two; Township Development Fund and Locality Development Fund.

Township Development Fund

Township Development Fund means a development fund to be set up in a prioritized township in a chosen region.

(a) Aim of the Fund

The aim of Township Development Fund is to directly help implement the integrated rural development project which has been drawn up on self help basis.

(b) Establishment of the Fund

The Township Development Fund is constituted of monetary contributions made through the following means:

Township Development Committee			70% of yearly TDC revenue is to be contributed	
taxes				
Departmental	contribution	for	Capital	expenditure for townshipwise rural development are
expenditure in ru	ral development		turned	over to Township Development Fund instead of
			incurrin	g it by the department itself.
			1)	Agricultural loan
			2)	Livestock breeding loan
			3)	Allotment for establishment of household water
				supplies
			4)	Allotment for establishment of water supplies for
				agricultural use
			5)	Allotment for establishment of forest plantations in rural areas
			6)	Allotment for construction of new school buildings
			7)	Allotment for creating energy sources and saving
				purposes
State subsidies			The tov	vnship concerned will receive annual or biennial subsidy
		accordi	ng to the following standard scales, if state finances	
			permit.	

Township Development Committee	70% of yearly TDC revenue is to be contributed	
taxes		
	 a) Subsidy to increase working capital at Ks 150,000 per head of those in poverty 	
	b) Social welfare investment at Ks 25000 per head of those in poverty	
	 c) Subsidy at Ks 25000 per head of those in poverty to better income generation 	
	 d) Subsidy at Ks 100,000 per head of those in poverty for development of village infrastructure 	
	 e) Subsidy at Ks 25,000 per head of those in poverty for environmental protection 	
	 f) Subsidy for development compatible with capability at Ks 25000 per head of those in poverty 	
	Remarks: The above-mentioned standard scales are to	
	be revised from time to time after being reviewed by experts.	
Contribution by developmental organizations	State-controlled development organs, INGOs, and local NGOs are to make contributions according to their own interests, expertise, or all-round development.	
Contribution by private entrepreneurs	Developmental investments by private businesses for production sharing are received. For example, entrepreneurs in contract farming, micro finance and payment of Ecosystem Service.	
Individual contributions	Voluntary contributions by persons interested in rural development. Contributions through Corporate Social Responsibility or as a proportion of corporate profits	

(c) Management of the Fund

Township Development Fund is to be managed by Township level Consortium of Development Partners constituted with bona fide elected representatives of rural people and representatives of Township level Consortium of Development Partners (consisting of developmental personnel and INGO and NGO personnel).

The procedure for fund management is to be rendered best through refresher courses and support from government departments and NGOs. Cash expenditure is to be regularly audited by

15

internationally recognized bodies. The funds at village level are to be regularly audited by local accountants of official recognition.

(d) Allotments out of the fund

10% of Township Development Fund is deemed to be administrative costs and 90% should directly go towards village development projects. A 24-month implementation program proposed by village tracts is to be directly submitted to Township Development Support Group. Twice a year, the plenary Township Development Meeting is held where the proposals coming from village tracts are scrutinized and adopted. Scrutinization procedure, directives and priorities are to be regularized and apparent and worthy of consensus.

Locality Development Fund

Locality Development Fund is the fund meant to be used in the district where the Township of priority stands or in a collection of districts which are topographically or administratively related.

(a) Aim of the Fund

Locality Development Fund is meant to be used for expenditure and investment for rural development in the Township of priority where feasibility studies, training, and initial capital investments would be needed. In other words it is Development Stimulus Fund, not comprehensive capital for development. Thus private entrepreneurs should be persuaded to participate in capitalization for the projects of locality development. If they find it hard to participate conditions could be created to invite investment from individuals with surplus cash.

(b) Procedure to set up a Fund

The following methods could be used to set up a fund:

	1	
Through local revenue	Constitution 2008 gives categories of revenue	
	which could be locally collected; a percentage of	
	State/Region revenue is to go towards the Fund. I	
	is not currently practicable for its small quantity. I	
	stands as a principle to be followed in the longe	
	term.	
Direct Subsidies	Capitalization by State is needed for locality	
Direct Subsidies	Capitalization by State is needed for locality development projects. However, how much for a	
Direct Subsidies		
Direct Subsidies	development projects. However, how much for a	
Direct Subsidies	development projects. However, how much for a locality of priority is hard to calculate, so such a	
Direct Subsidies	development projects. However, how much for a locality of priority is hard to calculate, so such a locality should receive Ks 1,000,000,000 per year	

Aid from internal and external organizations	Voluntary contributions from internal and external organizations interested in locality development
	projects are to be welcomed
Private investments	Private businessmen may participate in projects of
	the locality concerned by way of investment or
	transfer of a percentage of dividends as they relate
	to their own interests.

(c) Administration of the Fund

The Locality Development Fund falls in the responsibility of the Fund Management Committee constituted with suitable persons from locality wise Consortium of Development Partners. A team of experts shall prescribe the management procedures. The use of Fund is to be examined by internationally recognized auditors.

(d) Allocation of the Fund

Allotments out of the Locality Development Fund are made as follows:

- a) Use for feasibility study of locality project, document preparation and assessment =10%
- b) Capitalization for infrastructure = 30%
- c) Multipurpose Public services=20%
- d) Promotion Purposes

=10%

e) Capacity and Information

=10%

f) Land-based Economic Development

=20%

This allocation could be revised as necessary after coordination.

8. Strategy of Effective Collaboration

Achievement in poverty reduction of rural areas is faced with many challenges. This communitybased rural development calls for organizational reach up to poor people in far-flung rural areas so that they may participate on self helps basis. Prospects for success will be better if the private sector, NGOs and government departments work together hand in hand, rather than the State takes the sole responsibility. Thus the following system is to be established in order to have effective cooperation of all interested parties. 2) Holding coordination meetings for development projects

Organizing Consortiums of Development Partners

A Consortium of Development Partners means an organization interested in and committed to poverty reduction in Myanmar rural areas that is constituted with Government and willing partners like development organizations internal and external, civil organizations internal and external, civil organizations and private businessmen. The following 3 levels are needed to be formed for implementation of strategic projects in rural development:

- a) Union-level Consortium of Development Partners
- b) State/Region level Consortium of Development Partners
- c) Prioritized Township- level Consortium of Development Partners

(a) Aim of the Consortium of Development Partners

The Consortium of Development Partners is organized with the following aims:

- a) To identify projects responding to interested development category, or relevant topographical area
- b) To facilitate coordination matters in the implementation of development projects
- c) To improve development policy and procedure through mutual exchange of information and experiences among Development Partners

(b) Formation of the Consortium of Development Partners

Union-level Consortium of Development Partners shall be formed with departmental officials sent by the cabinet and those interested in working for rural development and responding to the following:

- a) Foreign aid organizations which are giving, or willing to give, technical and /or financial aid to official development projects inside Myanmar
- b) International organization (or) INGO currently engaged in official development projects inside Myanmar
- c) Local NGO, at least 1-year-old, being actually and formally engaged on self manageable basis in socio-economic development inside Myanmar
- d) Private-owned companies and financial institutions internal or external, which are functioning with investments inside Myanmar

Would-be development partners may send in their applications of intent accompanied by the following documents to Department of Rural Development.

- 1) Data description on organization and activities
- 2) Record on project implementation

- 3) The sector of the project to be participated and the land area to be covered
- 4) Status of prospective financial aid (or) technical cooperation

Recognition of Development Partners will be given as such based on the truth of items contained in the application and the extent of public opinion polled.

In forming State/Region- level Consortium of Development Partners responsible persons sent by State/Region Government concerned, personal assigned area-wise by Development of Rural Development, current development partners or candidates in State/Division concerned and local business societies are to be included.

In forming Township-level Consortium of Development Partners the Township Administrator and responsible personnel, responsible township-level personnel associated with rural development, business societies, and current or would be NGO partners in development.

(c) Management and Task-sharing among Development Partners

In order to carry out systematic administration to achieve the objective of Consortium of Development Partners, the Delivery Core Unit shall be formed and administrative duties and responsibilities of the members shall be set up to be followed accordingly.

Serial	Post	Responsible Person	Duties
1.	Chairperson	Person appointed by the government	 Taking a leading role in the implementation of the project activities -negotiating, setting up links with other organizations -making decisions on important matters approving activities and records and holding accountable for them
2.	Deputy Chairperson	Person elected by Development Partners	Acting on behalf the chairperson and acting as the spokesperson
3.	Secretary Group	 -First secretary appointed by Department of Rural Development -Second secretary selected from Development Partners 	-drawing action plans -managing and supporting the implementation process -supervising and monitoring activities

Serial	Post	Responsible Person	Duties
		 Third secretary selected from private organizations Fourth secretary appointed by International Non- government Development Organization Fifth secretary appointed by local Non-government organization 	-Corresponding and recording -assisting special task forces -negotiating between respective organizations
4.	Leaders in respective fields	People elected from those who have skills, expertise and interest in respective fields as needed by the project activities	Setting up standard operation procedures as per the needs of project activities for respective fields -negotiating between members
5.	Members	Members as per 6.1.2	Supporting project as per rural development strategy orparticipating in the project activities

(d) Meetings for Collaborative Development Activities

To achieve the objective of the Consortium of Development Partners, the following meetings will need to be held.

- 1) Regular Meetings of Delivery Core unit
- 2) Meetings of Receptive Fields
- 3) Quarterly Plenary Meetings of Consortium of Development partners
- 4) Annual Development Partners Conference

(e) Regular Meetings of Delivery Core Unit

The main purpose of this meeting is to give instructions on matters to be discussed and negotiated as per respective fields, to make necessary preparation for quarterly meetings. This meeting is to be held at least once quarterly and more meetings are to be held if needed. To hold meetings effectively, the following items need to be discussed on the agenda.

(i) The status of accomplishment of the tasks as per the decision during the previous meeting

- (ii) The status of the accomplishment of nation-wide rural development collaborative activities and the things that need to be done urgently
- (iii) Evaluation of procedures and directives for respective fields and measures to be taken to improve them
- (iv) Discussion of challenges of project implementation reported by development partners to be negotiated collaboratively
- (v) Matters relating to preparation of quarterly meetings

(f) Meetings of Receptive Fields

Exact guidelines, rules and regulations, procedures are needed in implementing all-inclusive community-based all-round rural development projects. If all the stakeholders implement the projects differently applying their own conventional methods, there'll be a lot of confusion resulting from these differences. On the other hand, if exact guidelines are not feasible, it will create limitations, causing ineffective implementation.

The challenge posed by rural development is that only when the real needs of villages are accommodated in a timely manner, their participation will increase and the success rate of the projects will also increase. So, practical conditions and well-established procedures and guidelines need to be developed equally. Activities such as creating methods, guidelines adaptable to Myanmar context based on the vast experience relating to development activities of partner organizations, building mutual understanding among partner organizations, evaluation and modification of implementation process need to be carried out regularly. Therefore, task forces for respective fields of expertise among developments partners are to be formed to discuss field-related issues and implementation issues.

The following task-forces are to be formed initially for Consortium of Development Partners and other task forces will have to be formed for other respective fields as needed.

- 1. Task Force for Participatory Planning
- 2. Task Force for Management of Development Information System
- 3. Task Force for Monitoring and Evaluation
- 4. Task Force for Procurement Guideline
- 5. Task Force for Training for Communication Management
- 6. Task Force for Financial Management Procedure
- 7. Task Force for Public Auditing and Grievance Procedure

(g) Quarterly Plenary Meeting of the Consortium of Development Partners

The meeting of Consortium of Development Partners is to be held quarterly. All the development partners are to be invited to attend the meeting and participate in the following sections on the agenda

Agenda

- a) Opening Speech
- b) Evaluation of the accomplished development activities during the previous quarter
- c) Sharing of Experiences

(In this section, research and assessment findings done by development partners, best practices and other relevant issues are to be shared with other partners.

- d) Discussion of Administrative Management Issues that need to be reconciled and agreed on (The Delivery Core Unit has to present measures taken in response to administrative management issues reported by development partners)
- e) Presenting future plans for the next quarter (The Delivery Core Unit has to present a prepared plan)
- f) Questions and Answers Section for Attendees
- g) Closing Speech

The meeting is to last (3) hour as per the above-mentioned agenda and a lot of preparations will need to be made .The Delivery Core Unit has to take responsibilities for this to bring about good results from the meeting.

(h) Annual Development Partners Conference

Sharing information, experience, progress, challenges and potentials of development partners with the public annually can help to identify what policy changes need to be made. In this meeting, research papers for respective fields which include experiences of development partner, findings and evaluation of development activities, and findings on development by external scholars and policy analysis will be presented and workshops at which rural people can share their own experiences and reflections on development activities will be held.

9. Good Governance Process for Progressive Rural Development Strategy

Achievement of rural development activities is not a one-time effort. It is neither enough to promote incomes of poor households nor enough to build a good foundation for socio-economic and environmental conservation. It is more important to sustain progressive rural development. Thus, avoiding short-term plan, it is necessary to set good governance process for progressive rural development.

Accountability

Local people should take a leading role in the process of making decisions and take on responsibilities and hold fully accountable in undertaking village development activities. They should not wait to receive benefits from other people and organizations but they should take complete responsibilities, holding directly accountable for them actions to carry out development activities successfully.

(a) Forming Village Development Support Groups Systematically

Village Development Support Groups (KaFaAhFa) should be formed with bonafide village representatives. A person who is selected by ten-household heads and hundred- household heads from village tracts and approved by villagers and who gets majority votes should be selected as KaFaAhFa Representative.

All the representatives from each village shall form Village Development Support Group, consisting of (5) to (9) representatives depending on the size of the village. (2) or o(3) female representatives should be included in the groups. All the representatives should be selected fairly during public meetings in areas of priority organized by civil societies so as to allow villagers to choose whoever they like freely. A Village Representative should satisfy the following qualities.

- a) He or she must live permanently in respective village
- b) He or she must be between 20 to 55.
- c) He or she must have primary education or be literate.
- d) He or she must have proven record of active participation in village social and developmental activities
- e) He or she must not be blacklisted socially, morally and financially.
- f) He or she must be healthy and must have commitment to development activities
- g) He or she must be selected unanimously

KaFaAhFa Group constituted with people who satisfy the above-mentioned qualities shall be formed as follow and be assigned duly.

Chairperson	-	The chairperson hall be selected by vote and appointed for two years
Secretary	-	The secretary shall be appointed by the chairperson and must be able to keep records and run day-to-day operations efficiently
Cashier	-	The cashier shall be a village representative, appointed by the chairperson
Auditor	-	The auditor shall be a village representative, appointed by the chairperson
Member	-	One to five members are to be appointed depending on the size of the villages.

The duties of the members of Village Development Support Groups are as follows:

- (A) to collect and keep records of economic, social, and developmental data
- (B) to write development proposals for identifying development needs and priorities by organizing public meetings and to submit them to the respective townships
- (C) to attend the trainings conducted in the respective townships or to send other suitable personnel to enhance capacity

- (D) to give guidance on program activities to be carried out in collaboration with village tract administration officers
- (E) to conduct public auditing annually in the village to make financial management procedures transparent
- (F) to carry out village development activities in collaboration with government departments concerned and other development organizations in the respective townships
- (G) to write and submit progress reports on development activities

Members of Village Development Support Groups are not paid workers as they participate in the activities on their own volition but they have the rights to honorarium approved and granted by villagers depending on the village development funds. Procedures need to be prescribed if any questions are to be raised against the actions of the representatives including the chairperson so that enquiries and hearing can be done systematically.

If it is proved to make any replacements, existing representatives have to be replaced with other people who are selected by vote.

(b) Forming Township Development Support Groups Systematically

KaFaAhFa representatives shall be selected by votes from Village Development Support Groups. (9) to (5) members shall be selected and 30% should be female representatives. Township Development Support Groups shall consist of a chair person, a secretary, a cashier and an auditor and executive members. The chairperson shall be selected by vote from MaFaAhFa representatives and the chairperson shall appoint executive members. The time span of MaFaAhFa shall be two years and annual honorarium shall be determined and granted depending on township development funds.

The main duties of MaFaAhFa are -

- a) to supervise development activities in the respective townships in collaboration with organizations concerned
- b) to organize plenary meetings in the respective townships biennially
- c) to keep township development funds and issue development funds as per decisions made at township development plenary meetings.
- d) to call for tenders and to make contracts as per prescribed standard procedures in procuring materials for the implementation of village projects in the respective townships
- e) to organize meetings associated with the implementation of village projects to form task forces to supervise respective assignments
- f) to solve problems arisenduring the implementation process of village projects to deal with grievances raised by people
- g) to write progress reports on development activities in the respective townships.

Department of Rural Development will have to take complete responsibilities for day-to-day operation of MaFaAhFa office and Township Development Partners Group will have to provide technical and administrative assistance.

Transparency

Transparency is important in implementing village development activities, especially in providing development funds to the villages directly for proposed projects. These projects can be implemented effectively only when people trust these development activities, resulting in an increase in their participation in the activities.

Therefore, to prevent development activities and development funds being misused by any person or group for their own sake, the following need to be done.

Prescribing Framework and Procedures systematically

In order to carry out activities as per rural development strategy systematically and equally, a proper frame work and procedures must be prescribed especially for the following programs.

- 1) Procedures and framework for prioritizing villages, households, and activities
- 2) Procedures for participatory project planning
- 3) Framework for development support and estimation associated with projects that can be proposed and implemented by villages; and calculation methods
- 4) Procedures for scrutinizing and approving village project proposals
- 5) Guidelines and Procedures for the procurement of materials for the projects
- 6) Procedures for financial management
- 7) Procedures for hearing and prosecuting for grievances and losses associated with the projects
- 8) Procedures for evaluating the progress of projects
- 9) Procedures for project support and evaluation of outputs

Task forces consisting experts form respective fields are to be formed to prescribe above-mentioned frameworks and procedures and follow them accordingly.

(a) Practicing Public Auditing

Financial Management and Task Accomplishment shall be done as per procedures prescribed by the government and development activities will become more transparent as they gain public trust due to public auditing carried out at the same time.

(b) Information Services

Giving accurate information to people and all the stakeholders is an important task for bringing about transparency. Therefore, at central level and township levels, Information and Communication task forces should be formed to provide services for releasing helpful and relevant information and answering questions. Similarly, in project villages, an effective Information and Communication System needs to be set up and used for respective areas. Especially, an Information and Communication System that is accessible to poor villagers who live at the edge of the villages and housewives who are simply busy doing household chores and can't get involved in social works needs to be set up.

Citizen Participation

Citizen Participation is an important need for good governance. Especially, the rights of people to participate in the process of decision making and making rational decisions for which their opinions are also taken into consideration areimportant. To implement this, the following should be done.

(a) Participatory Planning

Over the past two decades, international development organizations including UNDP in Myanmar have been using participatory planning. As a result of this, there have been a lot of experiences and best practices relating to this available in the country. These experiences should be reviewed and suitable approaches and procedures should be adopted.

(b) Biennial Development Forum

It is important for people to have chances to participate in the decision -making process of scrutinizing, approving of village development projects planned as per the needs of people. In this regard, plenary meetings of village development groups are to be held twice a year to create chances for people to be able to take part in the decision-making process indirectly through village representatives. Relevant procedures should be prescribed and followed.

(c) Practicing Participatory Monitoring and Evaluation System

In implementing village projects, it is needed to set up a Participatory Monitoring and Evaluation System in order to check task achievement and effectiveness of the projects and it should be carried out at least twice a year. Based on the findings, weaknesses need to be overcome in implementing village projects.

Enhancing Capacity of Effectiveness and Efficiency

In bringing about good governance for rural development, it is needed to enhance capacity of effectiveness and efficiency. The following need to be done for this.

- (A) **Collecting Project Indicators and Monitoring Progress**: It is needed to set principal indicators that can be easily interpreted in monitoring progress of the projects and they should be collected regularly and necessary measures are to be taken.
- (B) **Managing Risks**: It is necessary to predict possible risks and seek ways to overcome or minimize them.

- (C) **Enhancing Capacity:** The capacity of the stakeholders engaged in the village projects is an important factor for successful implementation of a project. So, capacity-building works should be done to train all the stakeholders to enhance their capacity.
- (D) Regulating by standardization: It is necessary to set standards to ensure quality for village project activities and a task force needs to be formed to check if project activities are carried out in compliance with set standards. Code of conduct and Performance Evaluation standards that are needed to evaluate the performance of personnel and organizations involved in the projects activities have to be set.

To be able to do so, development partners have to hold through discussions on the above - mentioned matter sand implement them duly.

Equity

It is needed to guarantee equity to bring about good rural development administration. It is also necessary to ensure that all the people regardless of their race, religion and sex have equal access to the benefits of rural development. Thus, equity as a basic principle should be taken into consideration in project planning, implementing and decision making. The procedures to prescribe must include this and it also needs to include this in setting indicators. It is also necessary to try and use gender-sensitive budgeting.

Rule of law

It is important that rural development activities are carried out in accordance with prevailing legal procedures. As rural development requires all-inclusive participation, all the activities need to be carried out in accordance with prevailing legal procedures set down sector-wise and in practical terms there are potential risks of confusion of legal procedures, and weaknesses .These may hinder implementation process. Similarly, if there are any cases for which legal action needs to be taken and if prompt actions are not taken there will be considerable losses. Therefore, in implementing rural development activities, a legal consultancy group should be formed to uphold law and it needs to be supported by all the stakeholders.

Responsiveness

Only when the needs of people in rural areas are accommodated in a timely manner, public participation will increase and development activities will be implemented successfully. Similarly, during the implementation period, there may be challenges, changes and public concerns. So, it is very important to promptly deal with the cases and cope with the challenges and changes. The collaborative actions among organizations for responding to current changes can take long and this may be a weak point. But, methods for collaborative actions among organizations concerned are already included in this framework for rural development strategy to overcome this weak point. Regular meetings among development partners are aimed at solving such a problem. However, the approach and process for enhancing comprehensive collaboration are faced with a lot of limitations due to the nature of development activities. So, collaboration with higher level organizations and authorities concerned and government ministries need to be established.

Thus, it is necessary to establish protocols to set up links and coordinate with Delivery Core Unit formed by the government and project commission.

As procedures for dealing with losses and grievances have been prescribed, it is necessary to follow them and relevant reports need to be written, published and discussed.

10. Time Schedule for Project Implementation

If the principles, strategies and tactics contained in this paper had been adopted, the remaining projects would necessarily be implemented in 30 months. These a time frame for completion is suggested as follows.

	Activity	Period
1	Forming Consortium of Development Partners	November & December, 2013
2	Conformation of contribution to Development Fund	December 2013
3	Formation of Task force according to sector concerned	December 2013
4	Adoption of working rules, procedure and performance standards	December 2013 & January 2014
5	Selecting areas of priority	December 2013
6	Training , capacity building	February 2014
7	Organizing and strengthening village tract development support groups	March 2014
8	Drawing up village projects	April and May 2014
9	Organizing plenary development partners meetings	June 2014
10	Signing agreements for village projects and financing	July 2014
11	Implementation	August 2014

1. Miscellaneous

Reduction of rural poverty is found to be feasible through the use of various means. Economic stability brought about by implementation of monetary, financial and trade policies should help rural development. Moreover, Union-level improvement of infrastructure and development of SEZs (Special Economic Zones) makes for national linking of States and Regions, at the same time affecting rural development positively. In addition, relevant socio-economic development activities based on agriculture could greatly affect rural development. As this paper suggests, implementation of community-based village local projects based on areas of priority should directly help rural households in poverty, thence leading to investment for creation of a basis of secure livelihood, it is believed. While purchasing power of the masses is raised in short term it should help in bringing about the development of private sector and dynamic economic activity as a consequence. Again people would trust and cooperate more in current democratization process because they are enjoying benefits as direct participants from development activities. As community-based civil organizations become more efficient civic duties and democratic values will become pronounced and help create an open society. Such a good basis, if realized, should help solve general dissatisfaction and social conflicts, creating good prospects for efforts to enjoy self-determination, it is hopefully suggested.

AILIEA(A)	Annex(A))
-----------	----------	---

Pages(1)

Status of poverty by District

able (•	Status of po				
No	District	Total Household	Total Population	Poverty Incidence (%)	Poor Household	Poor Population
1	Pathein (Ayeyarwaddy Region)	283553	1431579	35	99244	501053
2	Sittwe (Rakhine State)	219272	1248403	40	87709	499361
3	Hinthada (Ayeyarwaddy Region)	252393	1152543	42	106005	484068
4	Myingyan (Mandalay Region)	199157	1111596	41	81654	455754
5	Maungdaw (Rakhine State)	104051	687302	64	66593	439873
6	Meiktila(MandalayRegion)	159824	915616	45	71921	412027
7	Bago (Bago East Region)	285672	1618835	24	68561	388520
8 9	Myaungmya (Ayeyarwady Region) Taunggyi (Southern Shan State)	235600 259180	1257099 1323925	29 25	68324 64795	364559 330981
10	Minbu (Magway Region)	116924	666014	47	54954	313027
10	Pakokku (Magway Region)	191937	1181775	26	49904	307262
12	Maubin (Ayeyarwady Region)	164905	919199	33	54419	303336
13	Thayarwady (Bago West Region)	226214	1013630	27	61078	273680
14	Thayet (Magway Region)	132769	680014	39	51780	265205
15	Lashio (Northern Shan State)	78788	497099	49	38606	243579
16	Dawei (Tanintharyi Region)	80226	534131	43	34497	229676
17	Yangon (East) (Yangon Region)	412709	1907935	12	49525	228952
18	Kyain Ton (Shan East State)	59044	396024	57	33655	225734
19	Mawlamyine (Mon State)	220621	1320449	17	37506	224476
20	Yangon (North) (Yangon Region)	345277	1838266	12	41433	220592
21	Pyinoolwin (Mandalay Region)	139845	755294	29	40555	219035
22	Falam (Chin State)	44423	275446	79	35094	217602
23	Pyapon (Ayeyarwady Region)	168810	957972	22	37138	210754
24	Monywa (Sagaing Region)	214608	1260173	16	34337	201628
25	Muse (Northern Shan State)	60693	401474	50	30347	200737
26	Mandalay (Mandalay Region)	252835	1295143	14	35397	181320
27	Myeik (Tanintharyi Region)	97683	557883	30	29305	167365
28	Yangon (South) (Yangon Region)	276727	1349496	12	33207	161940
29	Kyaukse (Mandalay Region)	118259	598341	27	31930	161552
30	Hpa-An (Kayin State)	136248	865184	18	24525	155733
31	Magway (Magway Region)	232162	1258721	12	27859	151047
32	Taungoo (Bago Region)	178131	1001675	15	26720	150251
33	Shwebo(Sagaing Region)	242512	1405139	10	24251	140514
24	Sub Total Priority District	6191052	33683375	-	1632827	9031193
34 35	Katha (Sagaing Region) Kyaukme (Northern Shan State)	130384	770471	18	23469 24128	138685
36	Loilen (Southern Shan State)	114894 76712	660144 540125	21 23	17644	138630 124229
37	Thaton(Mon State)	122916	819736	15	17644	124229
38	Yangon (West) (Yangon Region)	196903	1020012	13	23628	122300
39	Mohnyin (Kachin State)	73438	481959	24	17625	115670
40	Hkamti (Sagaing Region)	46975	301308	37	17381	111484
41	Mindat (Chin State)	31278	184441	60	18767	110665
42	Sagaing (Sagaing Region)	91385	531935	20	18277	106387
43	Kyaukpyu (Rakhine State)	84819	441450	23	19508	101534
44	Nyaung-U (Mandalay Region)	42564	234495	41	17451	96143
45	Myitkyina (Kachin State)	52972	338514	28	14832	94784
46	BaMaw (Kachin State)	47179	326236	28	13210	91346
47	Pyin Ma Na (Mandalay Region)	130152	740864	12	15618	88904
48	Kawkareik (Kayin State)	66712	488438	17	11341	83034
49	Monghsat (Shan East State)				7002	70576
	wongnsat (Shan Last State)	20594	207575	34	7002	
50	Thandwe (Rakhine State)	60636	296229	23	13946	68133
51	Thandwe (Rakhine State) Yamethin (Mandalay Region)		296229 514915	23 12		68133 61790
51 52	Thandwe (Rakhine State) Yamethin (Mandalay Region) Puta-O (Kachin State)	60636 77672 13733	296229 514915 95512	23 12 63	13946 9321 8652	68133 61790 60173
51 52 53	Thandwe (Rakhine State) Yamethin (Mandalay Region) Puta-O (Kachin State) Gangaw (Magway Region)	60636 77672 13733 40747	296229 514915 95512 239273	23 12 63 25	13946 9321 8652 10187	68133 61790 60173 59818
51 52 53 54	Thandwe (Rakhine State) Yamethin (Mandalay Region) Puta-O (Kachin State) Gangaw (Magway Region) Kale (Sagaing Region)	60636 77672 13733 40747 74510	296229 514915 95512 239273 423960	23 12 63 25 14	13946 9321 8652 10187 10431	68133 61790 60173 59818 59354
51 52 53 54 55	Thandwe (Rakhine State) Yamethin (Mandalay Region) Puta-O (Kachin State) Gangaw (Magway Region) Kale (Sagaing Region) Tachileik (Easthern Shan State)	60636 77672 13733 40747 74510 20018	296229 514915 95512 239273 423960 129296	23 12 63 25 14 33	13946 9321 8652 10187 10431 6606	68133 61790 60173 59818 59354 42668
51 52 53 54 55 56	Thandwe (Rakhine State) Yamethin (Mandalay Region) Puta-O (Kachin State) Gangaw (Magway Region) Kale (Sagaing Region) Tachileik (Easthern Shan State) Kunlong (Northern Shan State)	60636 77672 13733 40747 74510 20018 13377	296229 514915 95512 239273 423960 129296 84600	23 12 63 25 14 33 49	13946 9321 8652 10187 10431 6606 6555	68133 61790 60173 59818 59354 42668 41454
51 52 53 54 55 56 57	Thandwe (Rakhine State) Yamethin (Mandalay Region) Puta-O (Kachin State) Gangaw (Magway Region) Kale (Sagaing Region) Tachileik (Easthern Shan State) Kunlong (Northern Shan State) Monghpyak (Easthern Shan State)	60636 77672 13733 40747 74510 20018 13377 17041	296229 514915 95512 239273 423960 129296 84600 100799	23 12 63 25 14 33 49 40	13946 9321 8652 10187 10431 6606 6555 6816	68133 61790 60173 59818 59354 42668 41454 40320
51 52 53 54 55 56 57 58	Thandwe (Rakhine State) Yamethin (Mandalay Region) Puta-O (Kachin State) Gangaw (Magway Region) Kale (Sagaing Region) Tachileik (Easthern Shan State) Kunlong (Northern Shan State) Monghpyak (Easthern Shan State) Loikaw (Kayah State)	60636 77672 13733 40747 74510 20018 13377 17041 35386	296229 514915 95512 239273 423960 129296 84600 100799 192438	23 12 63 25 14 33 49 40 11	13946 9321 8652 10187 10431 6606 6555 6816 3892	68133 61790 60173 59818 59354 42668 41454 40320 21168
51 52 53 54 55 56 57 58 59	Thandwe (Rakhine State) Yamethin (Mandalay Region) Puta-O (Kachin State) Gangaw (Magway Region) Kale (Sagaing Region) Tachileik (Easthern Shan State) Kunlong (Northern Shan State) Monghpyak (Easthern Shan State) Loikaw (Kayah State) Mawlaik (Sagaing Region)	60636 77672 13733 40747 74510 20018 13377 17041 35386 21493	296229 514915 95512 239273 423960 129296 84600 100799 192438 156003	23 12 63 25 14 33 49 40 11 11	13946 9321 8652 10187 10431 6606 6555 6816 3892 2364	68133 61790 60173 59818 59354 42668 41454 40320 21168 17160
51 52 53 54 55 56 57 58 59 60	Thandwe (Rakhine State) Yamethin (Mandalay Region) Puta-O (Kachin State) Gangaw (Magway Region) Kale (Sagaing Region) Tachileik (Easthern Shan State) Kunlong (Northern Shan State) Monghpyak (Easthern Shan State) Loikaw (Kayah State) Mawlaik (Sagaing Region) Kawthoung (Tanintharyi Region)	60636 77672 13733 40747 74510 20018 13377 17041 35386 21493 28028	296229 514915 95512 239273 423960 129296 84600 100799 192438 156003 167817	23 12 63 25 14 33 49 40 11 11 11	13946 9321 8652 10187 10431 6606 6555 6816 3892 2364 2803	68133 61790 60173 59818 59354 42668 41454 40320 21168 17160 16782
51 52 53 54 55 56 57 58 59 60 61	Thandwe (Rakhine State) Yamethin (Mandalay Region) Puta-O (Kachin State) Gangaw (Magway Region) Kale (Sagaing Region) Tachileik (Easthern Shan State) Kunlong (Northern Shan State) Monghpyak (Easthern Shan State) Loikaw (Kayah State) Mawlaik (Sagaing Region) Kawthoung (Tanintharyi Region) Tamu (Sagaing Region)	60636 77672 13733 40747 74510 20018 13377 17041 35386 21493 28028 13969	296229 514915 95512 239273 423960 129296 84600 100799 192438 156003 167817 90228	23 12 63 25 14 33 49 40 11 11 11 10 11	13946 9321 8652 10187 10431 6606 6555 6816 3892 2364 2803 1537	68133 61790 60173 59818 59354 42668 41454 40320 21168 17160 16782 9925
51 52 53 54 55 56 57 58 59 60 61 62	Thandwe (Rakhine State)Yamethin (Mandalay Region)Puta-O (Kachin State)Gangaw (Magway Region)Kale (Sagaing Region)Tachileik (Easthern Shan State)Kunlong (Northern Shan State)Monghpyak (Easthern Shan State)Loikaw (Kayah State)Mawlaik (Sagaing Region)Kawthoung (Tanintharyi Region)Tamu (Sagaing Region)Pyay (Westhern Bago Region)	60636 77672 13733 40747 74510 20018 13377 17041 35386 21493 28028 13969 173182	296229 514915 95512 239273 423960 129296 84600 100799 192438 156003 167817 90228 847835	23 12 63 25 14 33 49 40 11 11 11 10 11	13946 9321 8652 10187 10431 6606 6555 6816 3892 2364 2803 1537 1732	68133 61790 60173 59818 59354 42668 41454 40320 21168 17160 16782 9925 8478
51 52 53 54 55 56 57 58 59 60 61 62 63	Thandwe (Rakhine State)Yamethin (Mandalay Region)Puta-O (Kachin State)Gangaw (Magway Region)Kale (Sagaing Region)Tachileik (Easthern Shan State)Kunlong (Northern Shan State)Monghpyak (Easthern Shan State)Loikaw (Kayah State)Mawlaik (Sagaing Region)Kawthoung (Tanintharyi Region)Tamu (Sagaing Region)Pyay (Westhern Bago Region)Myawaddy (Kayin State)	60636 77672 13733 40747 74510 20018 13377 17041 35386 21493 28028 13969 173182 8502	296229 514915 95512 239273 423960 129296 84600 100799 192438 156003 167817 90228 847835 85669	23 12 63 25 14 33 49 40 11 11 11 10 11 5	13946 9321 8652 10187 10431 6606 6555 6816 3892 2364 2803 1537 1732 425	68133 61790 60173 59818 59354 42668 41454 40320 21168 17160 16782 9925 8478 4283
51 52 53 54 55 56 57 58 59 60 61 62 63 64	Thandwe (Rakhine State)Yamethin (Mandalay Region)Puta-O (Kachin State)Gangaw (Magway Region)Kale (Sagaing Region)Tachileik (Easthern Shan State)Kunlong (Northern Shan State)Monghpyak (Easthern Shan State)Loikaw (Kayah State)Mawlaik (Sagaing Region)Kawthoung (Tanintharyi Region)Tamu (Sagaing Region)Pyay (Westhern Bago Region)Myawaddy (Kayin State)Bawlake (Kayah State)	60636 77672 13733 40747 74510 20018 13377 17041 35386 21493 28028 13969 173182 8502 3365	296229 514915 95512 239273 423960 129296 84600 100799 192438 156003 167817 90228 847835 85669 24991	23 12 63 25 14 33 49 40 11 11 11 10 11	13946 9321 8652 10187 10431 6606 6555 6816 3892 2364 2803 1537 1732	68133 61790 60173 59818 59354 42668 41454 40320 21168 17160 16782 9925 8478
51 52 53 54 55 56 57 58 59 60 61 62 63 64 65	Thandwe (Rakhine State)Yamethin (Mandalay Region)Puta-O (Kachin State)Gangaw (Magway Region)Kale (Sagaing Region)Tachileik (Easthern Shan State)Kunlong (Northern Shan State)Monghpyak (Easthern Shan State)Loikaw (Kayah State)Mawlaik (Sagaing Region)Kawthoung (Tanintharyi Region)Tamu (Sagaing Region)Pyay (Westhern Bago Region)Myawaddy (Kayin State)Bawlake (Kayah State)Ling Khay	60636 77672 13733 40747 74510 20018 13377 17041 35386 21493 28028 13969 173182 8502 3365 23853	296229 514915 95512 239273 423960 129296 84600 100799 192438 156003 167817 90228 847835 85669 24991 129112	23 12 63 25 14 33 49 40 11 11 11 10 11 5	13946 9321 8652 10187 10431 6606 6555 6816 3892 2364 2803 1537 1732 425	68133 61790 60173 59818 59354 42668 41454 40320 21168 17160 16782 9925 8478 4283
51 52 53 54 55 56 57 58 59 60 61 62 63 64	Thandwe (Rakhine State)Yamethin (Mandalay Region)Puta-O (Kachin State)Gangaw (Magway Region)Kale (Sagaing Region)Tachileik (Easthern Shan State)Kunlong (Northern Shan State)Monghpyak (Easthern Shan State)Loikaw (Kayah State)Mawlaik (Sagaing Region)Kawthoung (Tanintharyi Region)Tamu (Sagaing Region)Pyay (Westhern Bago Region)Myawaddy (Kayin State)Bawlake (Kayah State)	60636 77672 13733 40747 74510 20018 13377 17041 35386 21493 28028 13969 173182 8502 3365	296229 514915 95512 239273 423960 129296 84600 100799 192438 156003 167817 90228 847835 85669 24991	23 12 63 25 14 33 49 40 11 11 11 10 11 5	13946 9321 8652 10187 10431 6606 6555 6816 3892 2364 2803 1537 1732 425	68133 61790 60173 59818 59354 42668 41454 40320 21168 17160 16782 9925 8478 4283

Annex(A)

District by the score of poverty % incidence and Population

No	District	Total Household	Total Population	Poverty Incidence	Poor Household	Poor Population	Poverty Score	Score of poor population	Total score
1	Minbu (Magway Region)	116924	666014	47	54954	313027	4	4	8
2	Meiktila(MandalayRegion)	159824	915616	45	71921	412027	4	4	8
3	Maungdaw (Rakhine State)	104051	687302	64	66593	439873	4	4	8
4	Myingyan (Mandalay Region)	199157	1111596	41	81654	455754	4	4	8
5	Hinthada (Ayeyarwaddy Region)	252393	1152543	42	106005	484068	4	4	8
6	Sittwe (Rakhine State)	219272	1248403	40	87709	499361	4	4	8
7	Dawei (Tanintharyi Region)	80226	534131	43	34497	229676	4	4	8
8	Lashio (Northern Shan State)	78788	497099	49	38606	243579	4	4	8
9	Muse (Northern Shan State)	60693	401474	50	30347	200737	4	3	7
10	Falam (Chin State)	44423	275446	79	35094	217602	4	3	7
11	Kyain Ton (Shan East State)	59044	396024	57	33655	225734	4	3	7
12	Thayet (Magway Region)	132769	680014	39	51780	265205	3	4	7
13	Thayarwady (Bago West Region)	226214	1013630	27	61078	273680	3	4	7
14	Maubin (Ayeyarwady Region)	164905	919199	33	54419	303336	3	4	7
15	Pakokku (Magway Region)	191937	1181775	26	49904	307262	3	4	7
16	Taunggyi (Southern Shan State)	259180	1323925	25	64795	330981	3	4	7
17	Myaungmya (Ayeyarwady Region)	235600	1257099	29	68324	364559	3	4	7
18	Pathein (Ayeyarwaddy Region)	283553	1431579	35	99244	501053	3	4	7
19	Nyaung-U (Mandalay Region)	42564	234495	41	17451	96143	4	2	6
20	Mindat (Chin State)	31278	184441	60	18767	110665	4	2	6
21	Kyaukse (Mandalay Region)	118259	598341	27	31930	161552	3	3	6
22	Myeik (Tanintharyi Region)	97683	557883	30	29305	167365	3	3	6
23	Pyinoolwin (Mandalay Region)	139845	755294	29	40555	219035	3	3	6
24	Bago (Bago East Region)	285672	1618835	24	68561	388520	2	4	6
25	Monghpyak (Easthern Shan State)	17041	100799	40	6816	40320	4	1	5
26	Kunlong (Northern Shan State)	13377	84600	49	6555	41454	4	1	5
27	Puta-O (Kachin State)	13733	95512	63	8652	60173	4	1	5
28	BaMaw (Kachin State)	47179	326236	28	13210	91346	3	2	5
29	Myitkyina (Kachin State)	52972	338514	28	14832	94784	3	2	5
30	Hkamti (Sagaing Region)	46975	301308	37	17381	111484	3	2	5
31	Taungoo (Bago Region)	178131	1001675	15	26720	150251	2	3	5
32	Hpa-An (Kayin State)	136248	865184	18	24525	155733	2	3	5
33	Monywa (Sagaing Region)	214608	1260173	16	34337	201628	2	3	5
	Sub Total Priority District	4304518	24016159		1450174	8157966			
34	Pyapon (Ayeyarwady Region)	168810	957972	22	37138	210754	2	3	5
35	Mawlamyine (Mon State)	220621	1320449	17	37506	224476	2	3	5
36	Tachileik (Easthern Shan State)	20018	129296	33	6606	42668	3	1	4
37	Gangaw (Magway Region)	40747	239273	25	10187	59818	3	1	4
38	Monghsat (Shan East State)	20594	207575	34	7002	70576	3	1	4
39	Kyaukpyu (Rakhine State)	84819	441450	23	19508	101534	2	2	4
40	Sagaing (Sagaing Region)	91385	531935	20	18277	106387	2	2	4
41	Mohnyin (Kachin State)	73438	481959	24	17625	115670	2	2	4
42	Thaton(Mon State)	122916	819736	15	18437	122960	2	2	4
43	Loilen (Southern Shan State)	76712	540125	23	17644	124229	2	2	4

District by the score of poverty % incidence and Population

32

No	District	Total Household	Total Population	Poverty Incidence	Poor Household	Poor Population	Poverty Score	Score of poor population	Total score
44	Kyaukme (Northern Shan State)	114894	660144	21	24128	138630	2	2	4
45	Katha (Sagaing Region)	130384	770471	18	23469	138685	2	2	4
46	Kawkareik (Kayin State)	66712	488438	17	11341	83034	2	2	4
47	Yangon (North) (Yangon Region)	345277	1838266	12	41433	220592	1	3	4
48	Yangon (East) (Yangon Region)	412709	1907935	12	49525	228952	1	3	4
49	Magway (Magway Region)	232162	1258721	12	27859	151047	1	3	4
50	Yangon (South) (Yangon Region)	276727	1349496	12	33207	161940	1	3	4
51	Mandalay (Mandalay Region)	252835	1295143	14	35397	181320	1	3	4
52	Thandwe (Rakhine State)	60636	296229	23	13946	68133	2	1	3
53	Pyin Ma Na (Mandalay Region)	130152	740864	12	15618	88904	1	2	3
54	Yangon (West) (Yangon Region)	196903	1020012	12	23628	122401	1	2	3
55	Shwebo(Sagaing Region)	242512	1405139	10	24251	140514	1	2	3
56	Bawlake (Kayah State)	3365	24991	11	370	2749	1	1	2
57	Myawaddy (Kayin State)	8502	85669	5	425	4283	1	1	2
58	Pyay (Westhern Bago Region)	173182	847835	1	1732	8478	1	1	2
59	Tamu (Sagaing Region)	13969	90228	11	1537	9925	1	1	2
60	Kawthoung (Tanintharyi Region)	28028	167817	10	2803	16782	1	1	2
61	Mawlaik (Sagaing Region)	21493	156003	11	2364	17160	1	1	2
62	Loikaw (Kayah State)	35386	192438	11	3892	21168	1	1	2
63	Kale (Sagaing Region)	74510	423960	14	10431	59354	1	1	2
64	Yamethin (Mandalay Region)	77672	514915	12	9321	61790	1	1	2
	Sub Total Other District	3818070	21204484		546609	3104913			
	Grand Total	8122588	45220643		1996783.4	11262879			

Poverty Score Range	Poor Population Range
1= 1-14	1= 2749 -76805
2= 15-25	2= 76806 -145383
2= 15-25	2= 76806 -145385
3=26-40	3=145384 -229314
4=41-79	4=229315 -501053

Annex(A)

Table (3).Suggested priority district based on the situation of poverty , beneficiary coverage , equity and operational feasibility

			opera					Score of	
No	District	Total Household	Total Population	Poverty Incidence	Poor Household	Poor Population	Poverty Score	poor	Total score
		nouscholu	ropulation	mendemee	nousenoid	ropulation	50010	population	30010
1	Sittwe (Rakhine State)	219272	1248403	40	87709	499361	4	4	8
2	Hinthada (Ayeyarwaddy Region)	252393	1152543	42	106005	484068	4	4	8
3	Myingyan (Mandalay Region)	199157	1111596	41	81654	455754	4	4	8
4	Meiktila(MandalayRegion)	159824	915616	45	71921	412027	4	4	8
5	Minbu (Magway Region)	116924	666014	47	54954	313027	4	4	8
6	Lashio (Northern Shan State)	78788	497099	49	38606	243579	4	4	8
7	Dawei (Tanintharyi Region)	80226	534131	43	34497	229676	4	4	8
8	Taunggyi (Southern Shan State)	259180	1323925	25	64795	330981	3	4	7
9	Maubin (Ayeyarwady Region)	164905	919199	33	54419	303336	3	4	7
10	Thayarwady (Bago West Region)	226214	1013630	27	61078	273680	3	4	7
11	Thayet (Magway Region)	132769	680014	39	51780	265205	3	4	7
12	Kyain Ton (Shan East State)	59044	396024	57	33655	225734	4	3	7
13	Falam (Chin State)	44423	275446	79	35094	217602	4	3	7
14	Muse (Northern Shan State)	60693	401474	50	30347	200737	4	3	7
15	Mindat (Chin State)	31278	184441	60	18767	110665	4	2	6
16	Mawlamyine (Mon State)	220621	1320449	17	37506	224476	2	3	5
17	Monywa (Sagaing Region)	214608	1260173	16	34337	201628	2	3	5
18	Hpa-An (Kayin State)	136248	865184	18	24525	155733	2	3	5
19	Hkamti (Sagaing Region)	46975	301308	37	17381	111484	3	2	5
20	Myitkyina (Kachin State)	52972	338514	28	14832	94784	3	2	5
21	BaMaw (Kachin State)	47179	326236	28	13210	91346	3	2	5
22	Puta-O (Kachin State)	13733	95512	63	8652	60173	4	1	5
23	Kunlong (Northern Shan State)	13377	84600	49	6555	41454	4	1	5
24	Monghpyak (Easthern Shan State)	17041	100799	40	6816	40320	4	1	5
25	Loilen (Southern Shan State)	76712	540125	23	17644	124229	2	2	4
26	Kawkareik (Kayin State)	66712	488438	17	11341	83034	2	2	4
27	Loikaw (Kayah State)	35386	192438	11	3892	21168	1	1	2
28	Bawlake (Kayah State)	3365	24991	11	370	2749	1	1	2
	Sub Total Priority District	3030019	17258322	1035	1022341	5818010			

Annex(A)

Table 4 .

Township in Recommended District

No	D	District	Village Tract	Village	Total Household	Total Population	Poverty Incidence (%)	Poor Household	Poor Population	Poverty Score	Score of poor population	Total score
1		Sittwe (Rakhine State)	554	1701	219272	1248403	40	87709	499361	4	4	8
	1	Sittwe	28	92	37746	227391	40	15098	90956			
$ \longrightarrow $	2	Kyauktaw	80	311	32232	193551	40	12893	77420			
	3	Mrauk-U	95	255	30757	163771	40	12303	65508			
\rightarrow	4	Rathedaung	89	214	26204	162169	40	10482	64868			
\rightarrow	5 6	Minbya Pauktaw	63 54	272 197	28275 24511	158737 137256	40 40	11310 9804	63495 54902			
	6 7	Pauktaw Ponnagyun	93	202	18866	137256	40	9804 7546	42328			
	8	Myebon	52	158	20681	99707	40	8272	39883			
2	0	Hinthada (Ayeyarwaddy Region)	377	2991	252393	1152543	40	106005	484068	4	4	8
	1	Hinthada	104	820	76547	347012	42	32150	145745			
	2	Myanaung	59	517	50290	240730	42	21122	101107			
	3	Ingapu	74	662	43842	217442	42	18414	91326			
	4	Zalun	67	456	40333	154913	42	16940	65063			
	5	Lemyethna	42	284	20795	105834	42	8734	44450			
2	6	Kyangin	31	252	20586	86612	42	8646	36377			
3	1	Myingyan (Mandalay Region)	365	1128	199157	1111596	41	81654	455754	4	4	8
	1	Kyauk Pa Taung Myin Chan	110 67	343 187	51127 50442	293120 261948	41 41	20962 20681	120179 107399			ł
-+	2	Taung Thar	78	247	43150	261948	41 41	17692	93972			<u> </u>
	4	Nwar Htoe Gyi	65	190	33399	190357	41 41	13694	78046	1		t
	5	Ngazun	45	161	21039	136971	41	8626	56158			<u> </u>
4		Meiktila(MandalayRegion)	263	1114	159824	915616	45	71921	412027	4	4	8
	1	Meiktila	59	389	55780	329294	45	25101	148182			
	2	Wundwin	70	218	41362	210981	45	18613	94941			
	3	Thazi	81	260	32070	196723	45	14432	88525			──
_	4	Mahlaing	53	247	30612	178618	45	13775	80378			
5		Minbu (Magway Region)	303	918	116924	666014	47	54954	313027	4	4	8
	1	Salin	103	396	39033	227321	47	18346	106841			
	2	Pwintbyu Minbu	53 68	197 139	29243 31813	201447 154556	47 47	13744 14952	94680 72641			
	4	Sidoktaya	47	113	8796	43514	47	4134	20452			
	5	Ngape	32	73	8039	39176	47	3778	18413			
6	-	Lashio (Northern Shan State)	367	1512	78788	497099	49	38606	243579	4	4	8
	1	Lashio	76	483	40949	255157	49	20065	125027			
	2	Tangyan	50	601	20610	122031	49	10099	59795			
	3	Hseni	33	188	9747	60489	49	4776	29640			
	4	Mongyai	26	240	7482	59422	49	3666	29117			<u> </u>
	5	Pangsang	86				49	0	0			
	6	Namphan	35				49	0	0			
	7	Pangwaun Mongmao	20 41				49 50	0	0			
7	0	Dawei (Tanintharyi Region)	143	425	80226	534131	43	34497	229676	4	4	8
	1	Launglon	42	110	21739	154942	43	9348	66625			
	2	Dawei	26	95	21397	146690	43	9201	63077			
	3	Thayetchaung	40	91	20333	126945	43	8743	54586			
	4	Yebyu	35	129	16757	105554	43	7206	45388			
8		Taunggyi (Southern Shan State)	240	2934	259180	1323925	25	64795	330981	3	4	7
	1	Taunggyi	25	333	76552	379604	25	19138	94901			──
$ \rightarrow $	2	Nyaungshwe	36	446	33507	154957	25	8377	38739			
	3	Kalaw	26 26	257	26902 27298	138852 137544	25	6726 6825	34713 34386			<u> </u>
-+	4	Pinlaung Lawksawk	19	508 225	27298	137544	25 25	5032	28273			<u> </u>
	6	Hsihseng	19	338	19725	109019	25	4931	27255			t
	7	Hopong	23	346	16126	84287	25	4032	21072			<u> </u>
	8	Pindaya	28	145	13723	69514	25	3431	17379			
	9	Pekon	13	211	12137	68995	25	3034	17249			
	10	Ywangan	30	125	13083	68060	25	3271	17015			
9		Maubin (Ayeyarwady Region)	239	1662	164905	919199	33	54419	303336	3	4	7
	1	Maubin	77	456	53593	291001	33	17686	96030	ļ		┣───
	2	Pantanaw	53	449	41218	242423	33	13602	80000			ł
 	3	Nyaungdon Danubyu	45 64	308 449	34321 35773	220549	33 33	11326 11805	72781 54525	}		ł
	4	Thayarwady (Bago West	04	449	35773	165226	33	11902	54525			
10		Region)	407	2041	226214	1013630	27	61078	273680	3	4	7
	1	Letpadan	50	310	34609	165014	27	9344	44554			
[2	Thayarwady	49	262	34819	162744	27	9401	43941			
	3	Nattalin	79	367	33197	160656	27	8963	43377			
		Minhla	56	247	25581	119610	27	6907	32295			<u> </u>
	4							6883	31133			1
	5	Okpho	55	245	25493	115309	27					
		Okpho Gyobingauk Monyo	55 50 38	245 271 207	25493 27079 29507	115309 114660 109149	27 27 27	7311	30958 29470			

Pages(5)

Annex(A)	

Table 4 .

Township in Recommended District

11 Immet Nagwony Region) 48 990 1.12780 6.8001 991 973 97370 1 2 Mendia 64 120 22.31 9735 11974 77373 1 4 Mendia 64 120 22.700 1198677 181 6.8007 24.810 1 1 4 Triggen 7.1 1.66 17937 128 1.800 3301 1 1 4 Triggen 7.3 1.74 1.4065 7.712 2.93 1.93 5.000 1 1 1. 1.41	No		District	Village Tract	Village	Total Household	Total Population	Poverty Incidence (%)	Poor Household	Poor Population	Poverty Score	Score of poor population	Total score
2 Minhis 84 130 22740 13987 39 8889 5442 3 Sinbaugue 47 136 19927 109147 39 7772 40461 4 Theyet 54 168 2078 38 4188 38340 5 Mindon 73 174 14040 7157 39 5473 29502 6 Karmun 53 151 1690 6742 39 579 25502 12 Mongong 22 738 26841 143431 5700 57 2738 4993 54451 30 3059 30 3059 137 26851 31 693 57 1778 25851 31 30 31437 26851 31 3147 30 31 3147 30 3147 30 31 <td< th=""><th colspan="2">11</th><th>Thayet (Magway Region)</th><th>383</th><th>990</th><th>132769</th><th>680014</th><th>39</th><th>51780</th><th>265205</th><th>3</th><th>4</th><th>7</th></td<>	11		Thayet (Magway Region)	383	990	132769	680014	39	51780	265205	3	4	7
3 Sintangee 47 136 1997 1937 39 7772 4061 4 Thoret 54 148 2078 60230 39 8108 83810 5 Mainto 73 124 1248 94023 39 5795 2502 6 Kamma 53 151 12468 7442 39 5795 2502 2 Mongbren 12 743 5904 398024 57 3735 2593 3 Mongbren 10 174 738 24951 3971 777 3946 3992 <td></td> <td>1</td> <td>Aunglan</td> <td>92</td> <td>231</td> <td>40395</td> <td>199341</td> <td>39</td> <td>15754</td> <td>77743</td> <td></td> <td></td> <td></td>		1	Aunglan	92	231	40395	199341	39	15754	77743			
4 Trayet 54 148 20789 9820 39 8108 93310 1 5 Mindon 73 1.14 1.0409 71557 39 5479 2707 1 6 Rama 53 151 1.669 6742 39 579 28302 - 12 Kentre 32 778 27831 1.9131 1.970 57 1.9238 1.9232 - - 3 Monghet 1.0 1.6 341 1.9313 1.9700 57 2.9231 - - - - - 1.0 <t< td=""><td></td><td>2</td><td>Minhla</td><td>64</td><td>150</td><td>22740</td><td>139697</td><td>39</td><td>8869</td><td>54482</td><td></td><td></td><td></td></t<>		2	Minhla	64	150	22740	139697	39	8869	54482			
5 Mondon 73 174 14499 71557 39 5479 22907 6 Kamma 53 151 14869 6742 39 5799 2600 2 Keyamon (Shan East State) 75 1373 59044 39024 57 31505 223734 4 3 2 Morgin 16 344 16313 16700 77 2938 49932 - 3 Morgin 10 174 7388 45299 57 4217 26219 - 4 Morgin 10 174 7388 45299 57 4217 26219 - - 5 Marman 6 236 37712 7 3504 217022 4 3 16 Fairm (Che State) 244 861 43866 - - - 4 3 4365 43866 - - - - - 3 3		3	Sinbaungwe	47	136	19927	103747	39	7772	40461			
6 Kanna 53 153 1489 6742 39 579 22302 12 Kyan Ton (Shan Fast State) 75 1423 59644 380024 57 33655 22374 4 3 1 Kengtong 10 334 10313 87600 57 9284 49292 3 Morgiang 10 174 7388 4599 57 4171 2613 3119 4552 57 1371 18846 314 4 33 4371 2583 1418 4 32 5444 79 4504 23831 14 3371 1486 4 33 41102 14 7384 338 91 9298 55555 79 7345 43896 1673 4 3 3 Morther 50 131 11417 35749 12536 167311 131 141		4	Thayet	54	148	20789	98230	39	8108	38310			
12 system 25 1473 93044 398024 57 33355 225734 4 9 1 Kengtung 32 718 20851 1048451 57 1715 10056 - 2 Morgang 16 334 1631 1710 75 9784 49332 - 4 Morghet 10 174 7398 46599 57 4127 22631 - - 4 Morghet 17 244 584 44423 275446 79 35049 4100 4 1 2 Hahm 31 69 3155 44423 275446 79 4505 43253 - - - 1 7 1015 117 596 131 1487 58748 79 10555 67741 - - 1 7 1473 10505 41073 1053 16774 117 17 17 117		5	Mindon	73	174	14049	71557	39	5479	27907			
Image: construction of the second s		6	Kamma	53	151	14869	67442	39	5799	26302			
2 Mongknet 16 334 16313 87600 57 9288 49932 3 Mongkot 10 1/4 7398 6599 57 4117 26210 4 Mongkot 10 1/4 7398 6599 57 4117 26210 5 Matman 6 2363 32712 57 11347 18646 1 Falam 87 187 8792 52028 79 6946 41102 2 Hatha 31 68 1457 87784 79 10055 67741 5 Tociang 22 1103 1188 2039 79 2225 11075 1 1 Kata 69 6461 2429 103055 50 12215 90738 1 2 Mace 64 4221 10574 1010555 41177	12		Kyain Ton (Shan East State)	75	1473	59044	396024	57	33655	225734	4	3	7
2 Mongang 16 334 16313 17700 97 928 49932 1 3 Monglo 10 174 738 4599 57 4217 22019 1 4 Monglo+1 17 241 119 4552 57 177 2581 1 5 Mathan 6 2363 12712 57 1347 18866 1 2 Hatha 11 60 816 4412 796 6503 38253 - 3 Thanting 85 131 1487 85748 79 10655 67741 - - 5 Torcang 127 960 6093 402474 50 30347 20737 4 3 1 Kutai 64 642 1221 1090 11655 50 1215 90737 4 3 1 Kutai 64 642 14217 1055		1	Kengtung	32	718	29851	184361	57	17015	105086			
3 Mongia 10 174 7398 45999 57 4217 2619 4 Monginet 17 244 1119 4512 57 1778 25851 1 Falam (Chrisbate) 244 581 44423 275446 79 35094 217002 4 38 1 Falam (Chrisbate) 244 581 44423 275446 79 35094 217002 4 38 2 Hahn 31 69 8165 48422 79 6450 38253 4 Tedim 55 133 1347 43847 79 10655 67741 14 Mase [Northern Shanslate) 177 960 6668 40124 10655 50 1215 50778 14 Mase [Northern Shan Slate) 13 Namba 4171 1720 10524 50 1517 51312 14		2		16	334	16313	87600	57	9298	49932			
4 Mongkhet 17 241 3119 45352 57 1778 25851 5 Matman 6 2363 32712 57 1347 18646 1 Falam (Chin State) 244 831 46423 275646 79 35094 227620 4 3 2 Hakha 31 69 8165 44422 79 6450 33233 3 Thantang 38 91 9228 55565 79 7345 43896 31 141 Torkang 32 193 31393 79 1255 18675 34 3 3047 20073 4 3 3 1 Kauka 69 464 24429 18055 50 12215 00278 3 Namkan 44 174 172390 <t< td=""><td></td><td></td><td></td><td></td><td></td><td></td><td></td><td></td><td></td><td></td><td></td><td></td><td></td></t<>													
S Matman 6 2363 23212 57 1147 18646 13 Falum (Chri State) 244 581 44423 27546 79 35094 217002 4 3 1 Falam 87 137 8792 5202 79 6450 3353													
13 Falam (Din State) 244 581 44423 275465 79 5504 217602 4 3 1 Falam 87 167 8792 52025 79 6464 1102 - 2 H4hah 31 69 8155 48422 79 6450 88253 - - - 3 Thantang 38 91 9298 55565 79 7345 43896 - <td< td=""><td></td><td></td><td></td><td></td><td></td><td></td><td></td><td></td><td></td><td></td><td></td><td></td><td></td></td<>													
John (animoly) John (a	13	5		244							1	3	7
2 Hakha 31 69 8165 44422 79 6450 3823 3 Thantang 38 91 9298 55565 79 7245 43866 4 Tedim 56 131 31497 8575 79 2526 18675 1 Kukai 69 464 2449 18055 50 1215 90278 1 Kukai 64 322 19034 114895 50 9517 57348 2 Muse 64 322 19034 114895 50 9517 57348 3 Namkan 44 174 17330 106224 50 8615 53112 41691 41379 20 31278 68695 60 7964 41379 31619 311323 <td></td> <td>1</td> <td></td> <td>,</td>		1											,
3 Thamtang 38 91 9298 55565 79 7745 43866 4 Tedim 56 131 13487 85748 79 1055 67741 5 Torxang 32 103 3198 28639 79 2556 18675 14 Muse (Northern Shan State) 177 960 60693 401474 50 30347 200737 4 3 1 Kurkai 69 464 24429 180555 50 12215 90778 4 3 2 Musa 64. 322 19034 114695 50 9517 7348 4 21 15 Mindat (Chin State) 28 920 31273 88955 60 7964 14379 4 23 3 Mindat 47 210 6576 42527 60 3946 25576 2 3 16 Maxupin/me (Mon State) 199													
4 Tedm 56 131 13487 85748 79 10655 67741 5 Tonzang 32 103 3198 23639 79 2526 18675 1 Kurkai 69 464 24429 180555 50 12115 900737 4 3 2 Muse 64 322 1934 114695 50 9517 57348													
S Tonzang 32 103 3198 23639 79 2526 18675 Image: Contract State 14 Muse (Northern Shan State) 177 960 66063 401474 50 30347 200737 4 3 1 Kutkai 69 464 24429 180555 50 12215 90278 Image: Contract State 1 2 Muse 64 322 19034 114695 50 9517 57348 Image: Contract State 2 100224 50 9615 53112 Image: Contract State 2 100224 50 9615 53112 Image: Contract State 2 11 Peletwa 98 42 13273 68956 60 7964 41379 Image: Contract State 2 Matupi 64 145 8515 56362 60 7104 41379 Image: Contract State 2 3 16 Mawamyine (Mon state) 199 53 202012 1120449 <td< td=""><td></td><td></td><td></td><td></td><td></td><td></td><td></td><td></td><td></td><td></td><td></td><td></td><td></td></td<>													
14 Muse (horthern Shan State) 177 960 60693 401474 50 30347 200737 4 3 1 Kutkai 69 464 24429 180555 50 1215 90278											<u> </u>		
Index (chain data) 1.0 3.00 3.000 1.00000 <th1< td=""><td>14</td><td>5</td><td></td><td></td><td></td><td></td><td></td><td></td><td></td><td></td><td></td><td></td><td>_</td></th1<>	14	5											_
1 1	14		•								4	3	7
1 100.0 24. 10.24 <th10.24< th=""> 10.24 10.24<</th10.24<>													
1 1 1/4													
Industry 120 310 3100 100000 1100000 1100000 1100000 1100000 1100000 1100000 1100000 11000000 11000000 11	45	3											
2 Matupi 64 145 8515 56362 60 5109 33817 3 Mindat 47 210 6576 42627 60 3946 25576 4 Kanpetlet 27 113 2914 16487 60 1748 9892 16 Mawlamyine (Mon State) 199 533 220621 1320449 17 37506 224476 2 3 1 Mawlamyine (Mon State) 199 533 220621 1320449 17 6374 39600 2 Kyalkmaraw 45 166 37495 2232941 17 66374 398600 3 Ye 31 139 38637 224729 17 6688 38204 <	15		Mindat (Chin State)	236	920	31278	184441	60	18767	110665	4	2	6
3 Mindat 47 210 6576 42627 60 3946 25576 111 4 Kanpetlet 27 113 2914 16487 60 1748 9892 111 16 Mawlamyine (Mon State) 199 539 220621 1320449 17 37506 224476 2 3 1 Mawlamyine (Mon State) 14 32 56962 327941 17 9684 55750 111 2 Kyaikmaraw 45 166 37395 322421 17 6568 38204 111 3 Yee 31 139 38637 224729 17 6568 38204 111 4 Mudon 39 55 35768 220015 17 6081 37403 111 6 Changzon 43 78 23303 147057 17 3962 25000 111 2 Salingyi 40 153 <		1	Paletwa	98	452	13273	68965	60	7964	41379			
4 Kanpetlet 27 113 2914 16487 60 1748 9892 16 Mawlamyine (Mon State) 199 539 220621 1320449 17 37506 224476 2 3 1 Mawlamyine (Mon State) 199 539 220621 1320449 17 37506 224476 2 3 2 Kyaikmaraw 45 166 37495 232941 17 6637 39600 3 Ye 31 139 38637 222015 17 6681 37403 4 Mudon 39 55 35768 220015 17 6681 37403 5 Thanbyuzayat 27 69 28456 167766 17 4838 28520 17 Monywa (Sagaing Region) 368 1334 214608 1260173 16 34337 201628 2 3 1 Monywa (Sagaing Region)		2	Matupi	64	145	8515	56362	60	5109	33817			
16 Mawlamyine (Mon State) 199 539 220621 1320449 17 37506 224476 2 3 1 Mawlamyine (Mon State) 14 32 56962 327941 17 9684 55750 2 Kyaikmaraw 45 166 37495 232941 17 6374 39600 4 Mudon 39 55 35768 22015 17 6081 37403 5 Thanbyuzayat 27 69 28456 167766 17 4838 28520 17 Monywa (Sagaing Region) 368 1334 214608 1260173 16 34337 201628 2 3 1 Monywa (Sagaing Region) 368 1334 214608 1260173 16 34337 201628 2 3 2 Salingyi 40 153 21118 163992 16 3379 2239 16		3	Mindat	47	210	6576	42627	60	3946	25576			
Image Image <thimage< th=""> <thi< td=""><td></td><td>4</td><td>Kanpetlet</td><td>27</td><td>113</td><td>2914</td><td>16487</td><td>60</td><td>1748</td><td>9892</td><td></td><td></td><td></td></thi<></thimage<>		4	Kanpetlet	27	113	2914	16487	60	1748	9892			
2 Kyaikmaraw 45 166 37495 232941 17 6374 39600 3 Ye 31 139 38637 224729 17 6568 38204 4 Mudon 39 55 35768 220015 17 6081 37403 5 Thanbyuzayat 27 69 28456 167766 17 4838 28520 6 Chaungzon 43 78 23303 147057 17 3962 25000 17 Monywa (Sagaing Region) 368 1334 214608 1260173 16 34337 201628 2 3 14 Monywa (Sagaing Region) 368 134 214608 1260173 16 3437 201628 2 3 15 Salingyi 40 153 21118 163992 16 3379 26239 1 4 Budalin 55 191 23630 142553 16 3781 22808 1 5 Yinmabin 43 165 22628 </td <td>16</td> <td></td> <td>Mawlamyine (Mon State)</td> <td>199</td> <td>539</td> <td>220621</td> <td>1320449</td> <td>17</td> <td>37506</td> <td>224476</td> <td>2</td> <td>3</td> <td>5</td>	16		Mawlamyine (Mon State)	199	539	220621	1320449	17	37506	224476	2	3	5
3 Ye 31 139 38637 224729 17 6568 38204 4 Mudon 39 55 35768 220015 17 6081 37403 5 Thanbyuzayat 27 69 28456 167766 17 4838 28520 6 Chaungzon 43 78 23303 147057 17 3962 25000 17 Monywa (Sagaing Region) 368 1334 214608 1260173 16 34337 201628 2 3 1 Monywa (Sagaing Region) 368 1334 214608 1260173 16 34337 201628 2 3 2 Salingyi 40 153 21118 163992 16 3379 26239 1 3 Ayadaw 39 158 24252 155835 16 3781 22808 1 4 Budalin 55 191 23630 142553 16		1	Mawlamyine	14	32	56962	327941	17	9684	55750			
4 Mudon 39 55 33768 220015 17 6081 37403 5 Thanbyuzayat 27 69 28456 167766 17 4838 28520 6 Chaungzon 43 78 23303 147057 17 3962 25000 17 Monywa (Sagaing Region) 368 1334 214608 1260173 16 34337 201628 2 3 1 Monywa (Sagaing Region) 368 1334 214608 1260173 16 34337 201628 2 3 2 Salingyi 40 153 21118 163992 16 3379 26239 3 Ayadaw 39 158 24252 155835 16 3880 24934 4 Budalin 55 191 23630 142533 16 3620 21839 5 Yinmabin 43 165 22628 136493 16 3620 21839		2	Kyaikmaraw	45	166	37495	232941	17	6374	39600			
5 Thanbyuzayat 27 69 28456 167766 17 4838 28520 6 Chaungzon 43 78 23303 147057 17 3962 25000 17 Monywa (Sagaing Region) 368 1334 214608 1260173 16 34337 201628 2 3 1 Monywa (Sagaing Region) 368 1334 214608 1260173 16 34337 201628 2 3 2 Salingyi 40 153 21118 163992 16 3379 26239 3 Ayadaw 39 158 24252 155835 16 3880 24934 4 Budalin 55 191 23630 142553 16 3781 22808 5 Yinmabin 43 165 22628 136493 16 3620 21839 7 Kani<		3	Ye	31	139	38637	224729	17	6568	38204			
6 Chaungzon 43 78 23303 147057 17 3962 25000 17 Monywa (Sagaing Region) 368 1334 214608 1260173 16 34337 201628 2 3 1 Monywa (Sagaing Region) 368 1334 214608 1260173 16 34337 201628 2 3 2 Salingyi 40 153 21118 163992 16 3379 26239 4 Budalin 55 191 23630 142553 16 3781 22808 5 Yinmabin 43 165 22628 136493 16 3620 21839 314593 16 3815 21630		4	Mudon	39	55	35768	220015	17	6081	37403			
17 Monywa (Sagaing Region) 368 1334 214608 1260173 16 34337 201628 2 3 1 Monywa (Sagaing Region) 58 194 58634 284476 16 9381 45516 1 2 Salingyi 40 153 21118 163992 16 3379 26239 1 3 Ayadaw 39 158 24252 155835 16 3880 24934 1 4 Budalin 55 191 23630 142553 16 3781 22808 1 5 Yinmabin 43 165 22628 136493 16 3620 21839 1 6 Pale 60 191 23844 135189 16 3815 21630 1 1 8 Chaung-U 27 89 18309 114112 16 2929 18258 1 18 Hpa-An 92 474 67295 400532 18 12113 72096 1 2		5	Thanbyuzayat	27	69	28456	167766	17	4838	28520			
1 Monywa 58 194 58634 284476 16 9381 45516 1 2 Salingyi 40 153 21118 163992 16 3379 26239 1 3 Ayadaw 39 158 24252 158353 16 3880 24934 1 4 Budalin 55 191 23630 142553 16 3781 22808 1 5 Yinmabin 43 165 22628 136493 16 3620 21839 1 6 Pale 60 191 23844 135189 16 3815 21630 1 7 Kani 46 193 22193 127523 16 3551 20404 1 8 Chaung-U 27 89 18309 114112 16 2929 18258 1 1 Hpa-An 92 474 67295 400532 18 <t< td=""><td></td><td>6</td><td>Chaungzon</td><td>43</td><td>78</td><td>23303</td><td>147057</td><td>17</td><td>3962</td><td>25000</td><td></td><td></td><td></td></t<>		6	Chaungzon	43	78	23303	147057	17	3962	25000			
2 Salingyi 40 153 21118 163992 16 3379 26239 3 Ayadaw 39 158 24252 155835 16 3880 24934 4 Budalin 55 191 23630 142553 16 3781 22808 5 Yinmabin 43 165 22628 136493 16 3620 21839 6 Pale 60 191 23844 135189 16 3815 21630 7 Kani 46 193 22193 127523 16 3551 20404 <td>17</td> <td></td> <td>Monywa (Sagaing Region)</td> <td>368</td> <td>1334</td> <td>214608</td> <td>1260173</td> <td>16</td> <td>34337</td> <td>201628</td> <td>2</td> <td>3</td> <td>5</td>	17		Monywa (Sagaing Region)	368	1334	214608	1260173	16	34337	201628	2	3	5
3 Ayadaw 39 158 24252 155835 16 3880 24934 Image: constraint of the state		1	Monywa	58	194	58634	284476	16	9381	45516			
4 Budalin 55 191 23630 142553 16 3781 22808 Image: constraint of the state of the stat		2	Salingyi	40	153	21118	163992	16	3379	26239			
5 Yinmabin 43 165 22628 136493 16 3620 21839		3	Ayadaw	39	158	24252	155835	16	3880	24934			
6 Pale 60 191 23844 135189 16 3815 21630 7 Kani 46 193 22193 127523 16 3551 20404 8 Chaung-U 27 89 18309 114112 16 2929 18258 3 <		4	Budalin	55	191	23630	142553	16	3781	22808			
7 Kani 46 193 22193 127523 16 3551 20404 8 Chaung-U 27 89 18309 114112 16 2929 18258 18 Hpa-An (Kayin State) 259 1464 136248 865184 18 24525 155733 2 3 1 Hpa-An (Kayin State) 92 474 67295 400532 18 12113 72096 2 Hlaingbwe 73 363 43229 257741 18 7781 46393 3 3 3 3 3 3 3 3 3 3 3		5	Yinmabin	43	165	22628	136493	16	3620	21839			
8 Chaung-U 27 89 18309 114112 16 2929 18258 Image: Constraint of the system of the syste		6	Pale	60	191	23844	135189	16	3815	21630			
8 Chaung-U 27 89 18309 114112 16 2929 18258 Image: Constraint of the system of the syste													Γ
18 Hpa-An (Kayin State) 259 1464 136248 865184 18 24525 155733 2 3 1 Hpa-An 92 474 67295 400532 18 12113 72096 3 12113 72096		8		27						18258			
1 Hpa-An 92 474 67295 400532 18 12113 72096 Image: constraint of the system of the syste	18										2	3	5
2 Haingbwe 73 363 43229 257741 18 7781 46393 3 Hpapun 34 305 14493 121156 18 2609 21808 4 Thandaunggyi 60 322 11231 85755 18 2022 15436 19 Hkamti (Sagaing Region) 225 688 46975 301308 37 17381 111484 3 2 1 Homalin 77 333 25159 161243 37 9309 59660		1											
3 Hpapun 34 305 14493 121156 18 2609 21808 4 Thandaunggyi 60 322 11231 85755 18 2022 15436 19 Hkamti (Sagaing Region) 225 688 46975 301308 37 17381 111484 3 2 1 Homalin 77 333 25159 161243 37 9309 59660 2 Lahe 37 102 6545 42444 37 2422 15704 3 Nanyun 60 110 5475 40482 37 2026 14978 <													
4 Thandaunggyi 60 322 11231 85755 18 2022 15436 Image: Constraint of the system of the s													
19 1 Hkamti (Sagaing Region) 225 688 46975 301308 37 17381 111484 3 2 1 Homalin 77 333 25159 161243 37 9309 59660 <td></td>													
1 Homalin 77 333 25159 161243 37 9309 59660 2 Lahe 37 102 6545 42444 37 2422 15704 3 Nanyun 60 110 5475 40482 37 2026 14978 14978	19	-									2	2	5
2 Lahe 37 102 6545 42444 37 2422 15704 102 3 Nanyun 60 110 5475 40482 37 2026 14978 14978		1									J	2	
3 Nanyun 60 110 5475 40482 37 2026 14978													
4 mkannu 29 /5 5652 30/30 3/ 2091 113/0													
5 Lay Shi 22 68 2413 14784 37 893 5470													

Annex(A)

Table 4.

Township in Recommended District

No		District	Village Tract	Village	Total Household	Total Population	Poverty Incidence (%)	Poor Household	Poor Population	Poverty Score	Score of poor population	Total score
20		Myitkyina (Kachin State)	220	905	52972	338514	28	14832	94784	3	2	5
	1	Myitkyina	30	73	27006	174140	28	7562	48759			
	2	Waingmaw	41	211	15253	92459	28	4271	25889			
	3	Injangyang	64	313	4379	23957	28	1226	6708			
	4	Chipwi	41	124	2353	16972	28	659	4752			
	5	Tanai	18	59	2519	16132	28	705	4517			
	6	Tsawlaw	26	125	1462	14854	28	409	4159			
21		BaMaw (Kachin State)	178	790	47179	326236	28	13210	91346	3	2	5
	1	Bhamo	46	77	15752	124049	28	4411	34734			
	2	Momauk	54	303	11118	81253	28	3113	22751			
	3	Shwegu	37	105	10793	64427	28	3022	18040			
	4	Mansi	41	305	9516	56507	28	2664	15822			
22		Puta-O (Kachin State)	122	841	13733	95512	63	8652	60173	4	1	5
	1	Puta-O	15	114	8136	52803	63	5126	33266			
	2	Sumprabum	41	349	1161	13263	63	731	8356			
	3	Khaunglanhpu	25	210	1800	13064	63	1134	8230			
	4	Machanbaw	27	108	1482	9188	63	934	5788			
	5	Nawngmun	14	60	1154	7194	63	727	4532			
23		Kunlong (Northern Shan State)	26	170	13377	84600	49	6555	41454	4	1	5
	1	Kunlong	26	168	8441	57090	49	4136	27974			
	2	Hopang		2	4936	27510	49	2419	13480			
24		Monghpyak (Easthern Shan State)	44	499	17041	100799	40	6816	40320	4	1	5
	1	Mongyawng	21	307	4792	29191	40	1917	11676			
	2	Monghpyak	23	192	4660	25198	40	1864	10079			
25		Loilen (Southern Shan State)	151	1789	76712	540125	23	17644	124229	2	2	4
	1	Loilen	20	310	19607	114317	23	4510	26293			
	2	Mongkaung	25	348	12137	96393	23	2792	22170			
	3	Nansang	21	203	15258	84400	23	3509	19412			
	4	Kyethi	32	399	8332	81607	23	1916	18770			
	5	Monghsu	18	175	8245	76773	23	1896	17658			
<u> </u>	6	Laihka	20	217	8420	53126	23	1937	12219			
	7	Kunhing Kawkareik (Kayin	15	137	4713	33509	23	1084	7707			
26		State)	106	545	66712	488438	17	11341	83034	2	2	4
	1	Kawkareik	54	259	31528	273258	17	5360	46454			
	2	Kyainseikgyi	52	286	35184	215180	17	5981	36581			
27		Loikaw (Kayah State)	59	426	35386	192438	11	3892	21168	1	1	2
	1	Loikaw	13	127	17453	97155	11	1920	10687			
	2	Demoso	27	164	12459	68322	11	1370	7515			
	3	Hpruso	15	115	4822	23741	11	530	2612			
	4	Shadaw	4	20	652	3220	11	72	354			
28		Bawlake (Kayah State)	22	86	3365	24991	11	370	2749	1	1	2
	1	Hpasawng	9	57	1037	11430	11	114	1257			
	2	Bawlakhe	8	17	1392	7221	11	153	794			
	3	Mese	5	12	936	6340	11	103	697			
		Sub Total Priority District			3030019	17258322	1035	1022341	5818010			

Pages(7)

Annex(A)
	,

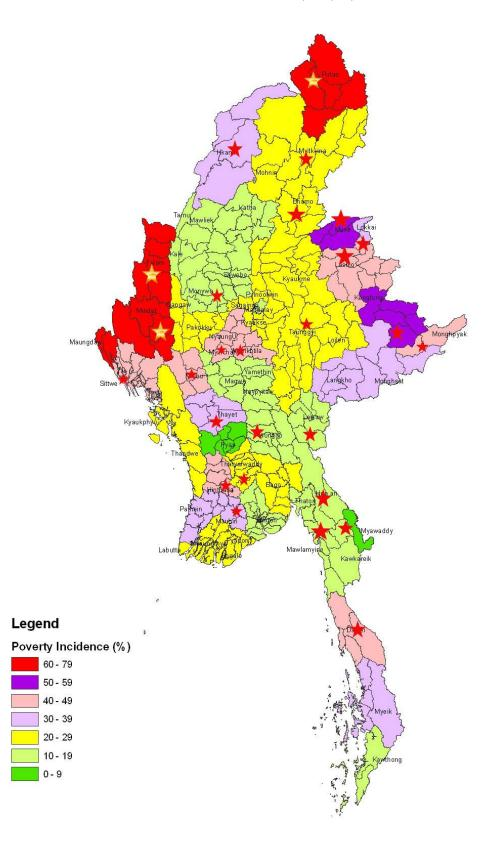
Table 5.

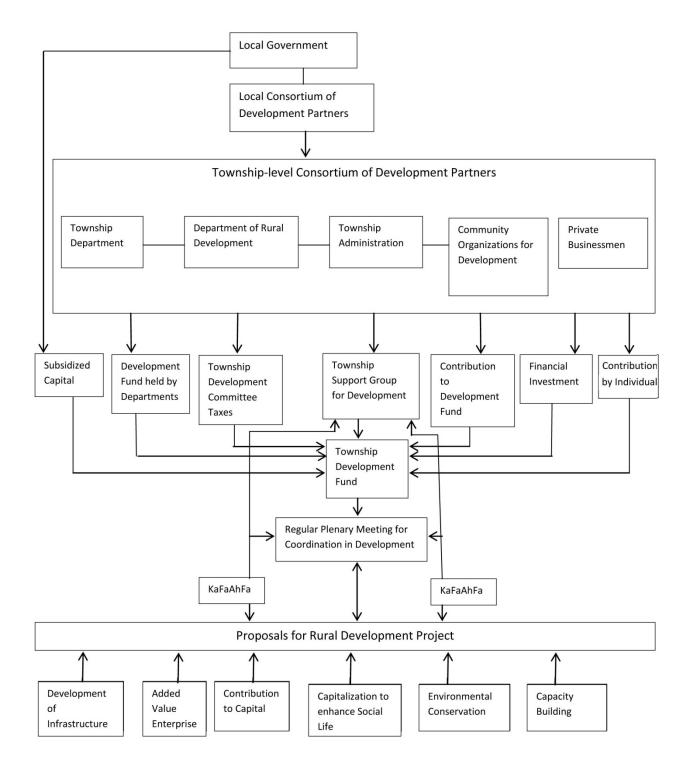
Summary of Poverty data in recommended Township

No	State & Region	District	Township	Village Tract	Village	Total Household	Total Population	Poor Household	Poor Population
1	Kachin	3	15	520	2536	113884	760262	36694	246303
2	Kayah	2	7	81	512	38751	217429	4263	23917
3	Kayin	2	6	365	2009	202960	1353622	35866	238768
4	Chin	2	9	480	1501	75701	459887	53861	328267
5	Mon	1	6	199	539	220621	1320449	37506	224476
6	Rakhine	1	8	554	1701	219272	1248403	87709	499361
7	Shan	7	37	1080	9337	564835	3344046	198418	1207033
8	Sagaing	2	13	593	2022	261583	1561481	51718	313112
9	Magway	2	11	686	1908	249693	1346028	106734	578232
10	Mandalay	2	9	628	2242	358981	2027212	153575	867782
11	Tanintharyi	1	4	143	425	80226	534131	34497	229676
12	Bago	1	8	407	2041	226214	1013630	61078	273680
13	Ayeyarwady	2	10	616	4653	417298	2071742	160424	787404
	Union	28	143	6352	31426	3030019	17258322	1022341	5818010

Pages(8)

Chart I: Poverty Map by District





Township-level Management of Rural Development Fund